3785 WILSHIRE BLVD, LOS ANGELES, CA 90010

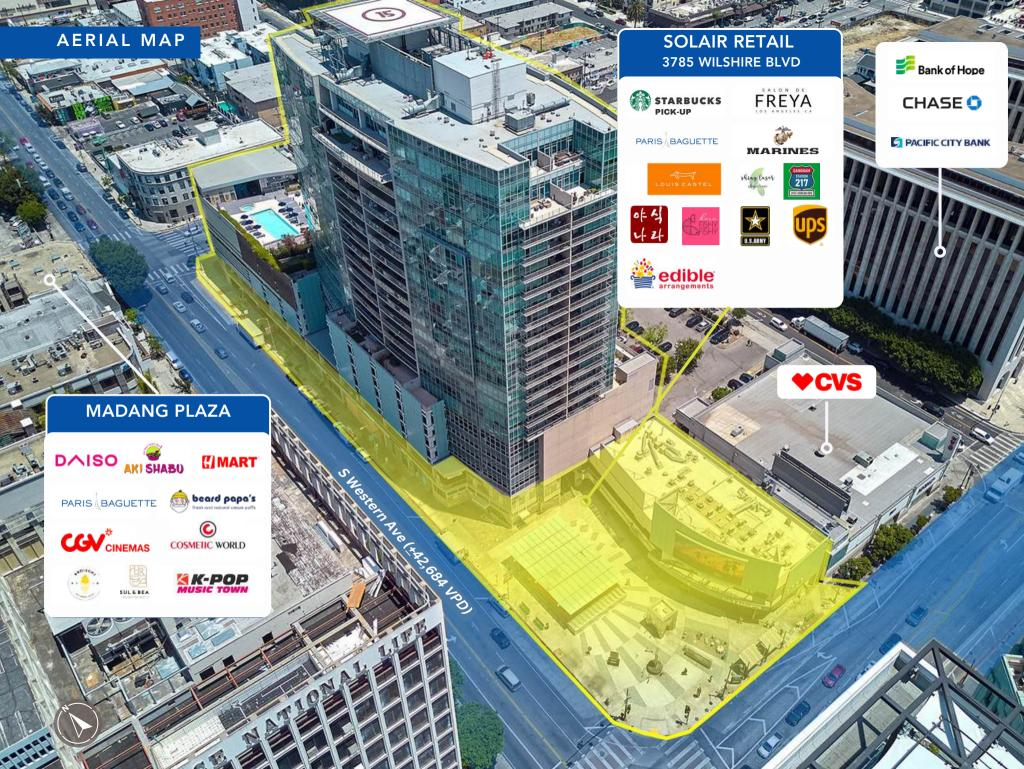
SOLAIR RETAIL

FOR LEASE



MARK HONG

Cal Dre #01067529 213.251.9000 markhong@korusre.com



PROPERTY SUMMARY



3785 Wilshire Blvd Los Angeles, CA 90010



LEASE RATE

\$3.00 + NNN

BUILDING SIZE





PARKING

150 Parking Spaces (3.7 per 1,000)

PROPERTY INFORMATION

- Food/Restaurant use available
- NEC of Wilshire Boulevard and Western Ave.
- Retail fronts the entire block of Western Ave.
- 150 parking spaces for retail in the underground garage.
- Adjacent to MTA Metro Station (Purple Line.)
- One of the highest-density neighborhoods in the U.S. (±661,694 residents within a three-mile radius)

CO-ANCHORED BY













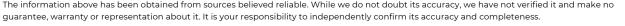








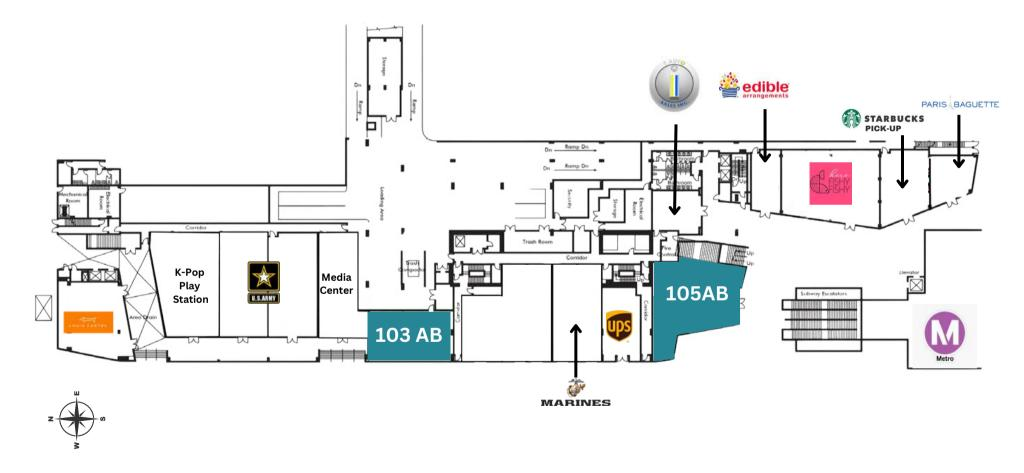




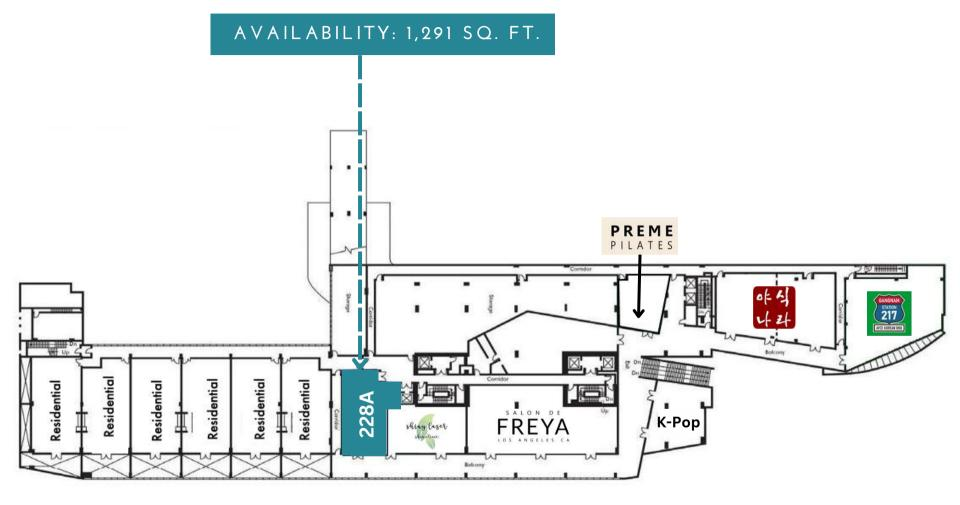
SITE PLAN - GROUND FLOOR

AVAILABILITY:

103 AB: 1,604 Sq. Ft. 105 AB: 2,770 Sq. Ft.



SITE PLAN - SECOND FLOOR







PROPERTY IMAGES







DEMOGRAPHICS

| | | 1 MILE | 3 MILES | 5 MILES |
|---------|--|----------|----------|------------|
| | Population | | | |
| | 2023 Estimated Population | 110,059 | 661,694 | 1,228,69 2 |
| | 2028 Projected Population | 109,448 | 654,703 | 1,213,887 |
| | 2010 Census Population | 101,707 | 628,702 | 1,177,191 |
| 1 in in | Households | | | |
| | 2023 Estimated Households | 43,213 | 248,172 | 473,906 |
| | 2028 Projected Households | 42,824 | 245,439 | 467,868 |
| | 2010 Census Households | 40,481 | 235,118 | 453,229 |
| | Income | | | |
| | 2023 Estimated Average Household Income | \$68,189 | \$76,267 | \$87,545 |
| | 2023 Median Household Income | \$49,092 | \$52,357 | \$59,626 |







The information above has been obtained from sources believed reliable. While we do not doubt its accuracy, we have not verified it and make no guarantee, warranty or representation about it. It is your responsibility to independently confirm its accuracy and completeness.