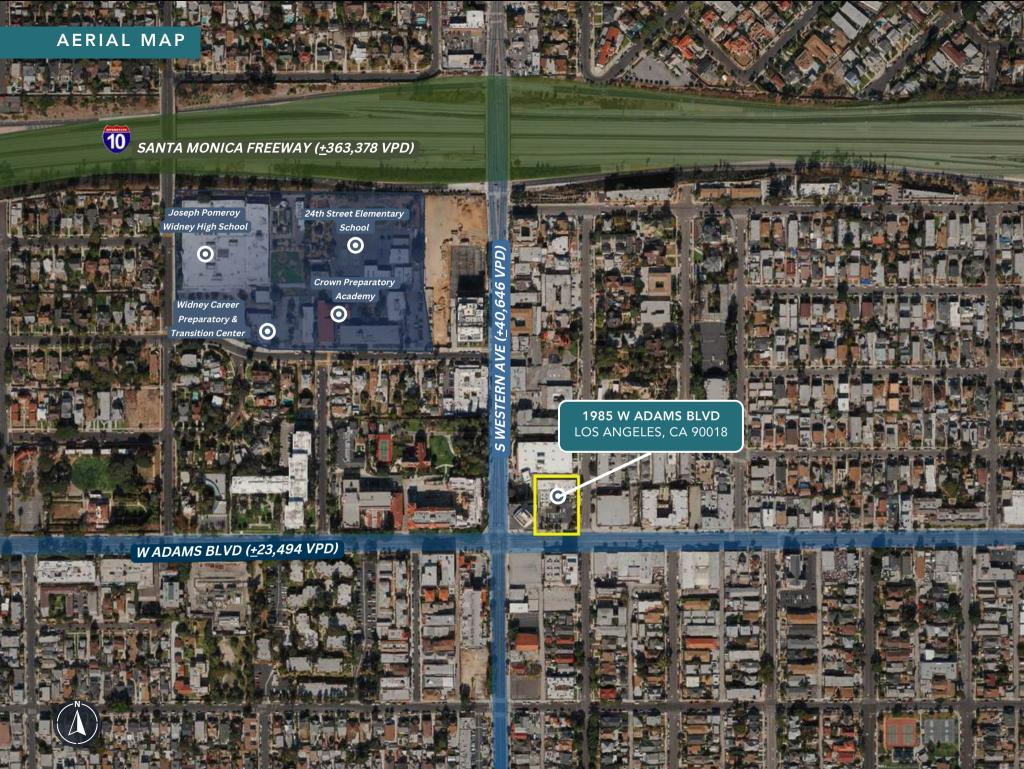
MULTI-TENANT SHOPPING CENTER



S WESTERN AVE (±40,646 VPD)

MARK HONG

Cal Dre #01067529 213.251.9000 markhong@korusre.com W ADAMS BLVD (<u>+</u>23,494 VPD)



PROPERTY INFORMATION

1985 W ADAMS BLVD #107, LOS ANGELES, CA 90018



LEASE RATE \$2.75

Modified Gross (MG)



APN

5058-015-006



BUILDING SIZE

<u>+</u>11,480 Sq. Ft.



2,330 Sq. Ft.



LAND SIZE


<u>+</u>33,252 Sq. Ft.



1995

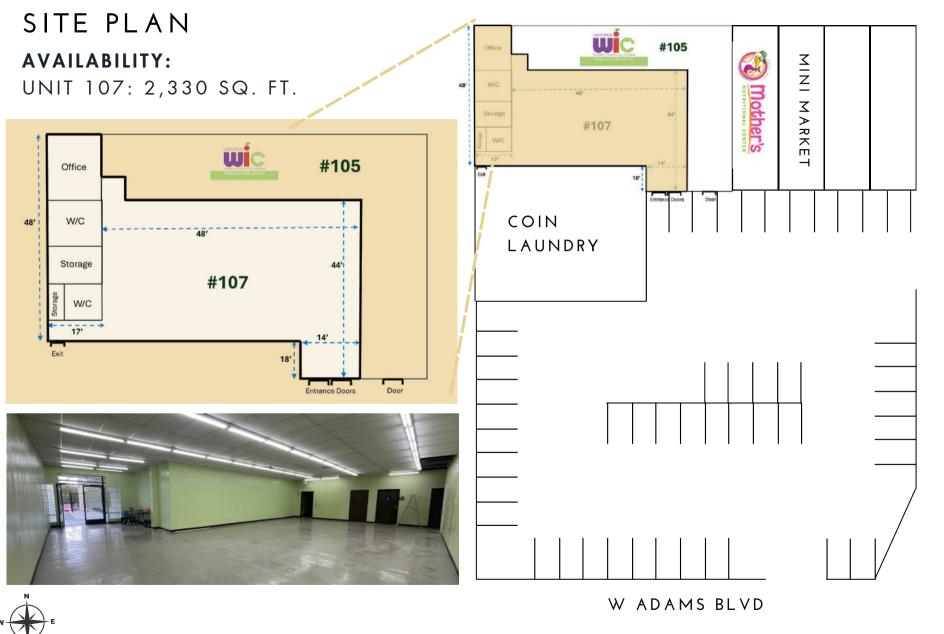


46 Spaces



PROPERTY HIGHLIGHTS

- Ideal for Food Use, Retail, or Office
- Multi-Tenant Shopping Center
- WIC (Women, Infants, and Children) Anchored Center.
- · Convenient On-Site Parking
- Close Proximity to Santa Monica (10) Freeway
- Demographics of 559,283 Population in a 3-mile radius.





The information above has been obtained from sources believed reliable. While we do not doubt its accuracy, we have not verified it and make no guarantee, warranty or representation about it. It is your responsibility to independently confirm its accuracy and completeness.

DEMOGRAPHICS

		1 MILE	3 MILES	5 MILES
	Population			
	2024 Estimated Population	55,712	559,283	1,223,262
	2028 Projected Population	55,096	574,931	1,286,692
	2010 Census Population	60,442	583,883	1,286,692
1 in this	Households			
	2024 Estimated Households	17,351	211,608	476,918
	2028 Projected Households	16,552	206,181	463,921
	2010 Census Households	19,226	212,551	482,928
(\$) —	Income			
	2024 Estimated Average Household Income	\$70,398	\$72,413	\$82m553
	2024 Median Household Income	\$48,765	\$49,347	\$56,613







MARK HONG CAL DRE #01067529 213.251.9000 markhong@korusre.com